PART 3 This ordinance takes effect on

	1
	2
	3
	ے 4
	5
	6
	7
	8
	9
1	0
1	1
1	-
1	
1	<u>ح</u>
1	4
1	
1	6
1	7
1	8
	9
2	<u> </u>
ュ つ	1
2	1
2	
2	4
_	_
2	5
_	_
2	6
2	
2	8
2	9
	0
о 3	1
S S	2
3	
	4
3	5 6
3	6

### ORDINANCE NO.

AN ORDINANCE AMENDING ORDINANCE NO. 20090312-027 TO AMEND THE MARTIN LUTHER KING, JR. BOULEVARD (MLK) TRANSIT ORIENTED DEVELOPMENT DISTRICT (TOD) STATION AREA PLAN, AN ELEMENT OF THE IMAGINE AUSTIN COMPREHENSIVE PLAN TO CHANGE THE BOUNDARY OF THE MLK TOD STATION AREA PLAN, AND AMENDING ORDINANCE NO. 011129-67, WHICH ADOPTED THE ROSEWOOD NEIGHBORHOOD PLAN AS AN ELEMENT OF THE IMAGINE AUSTIN COMPREHENSIVE PLAN, TO CHANGE THE LAND USE DESIGNATION ON THE FUTURE LAND USE MAP FOR THE PROPERTY LOCATED AT 2967 MANOR ROAD.

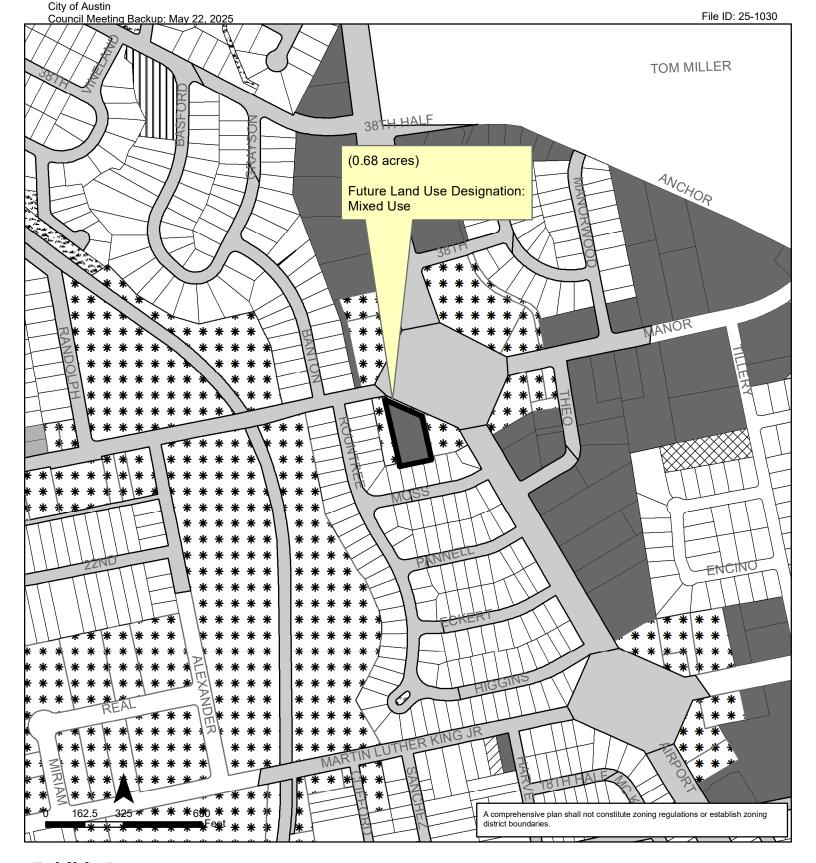
#### BE IT ORDAINED BY THE CITY COUNCIL OF THE CITY OF AUSTIN:

**PART 1.** Exhibit "D" of Ordinance No. 20090312-027 (*MLK Boulevard TOD Station Area Plan*) is amended to change the Land Use and Design Concept Plan to remove the property located at 2967 Manor Road from the TOD District Boundary as shown on **Exhibit "A"** incorporated in this ordinance and described in File NPA-2024-0008.02 at the Planning Department.

**PART 2.** Ordinance No. 011129-67 is amended to change the land use designation for the property located at 2967 Manor Road from Specific Regulating District to Mixed Use on the future land use map attached as shown on **Exhibit "B"** incorporated in this ordinance and described in File NPA-2024-0008.02 at the Planning Department.

2025

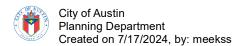
1 AK1 5. 11115 01	diffalice takes effect off		, 2023.	
PASSED AND A	APPROVED			
		§ 8		
	, 2025	\$ <b>&amp;</b>		
	, 2020	θ	Kirk Watson	
			Mayor	
APPROVED:		ATTEST:		
	Deborah Thomas		Myrna Rios	
	Interim City Attorney		City Clerk	

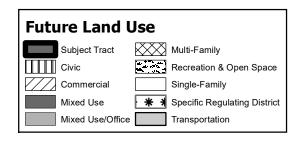


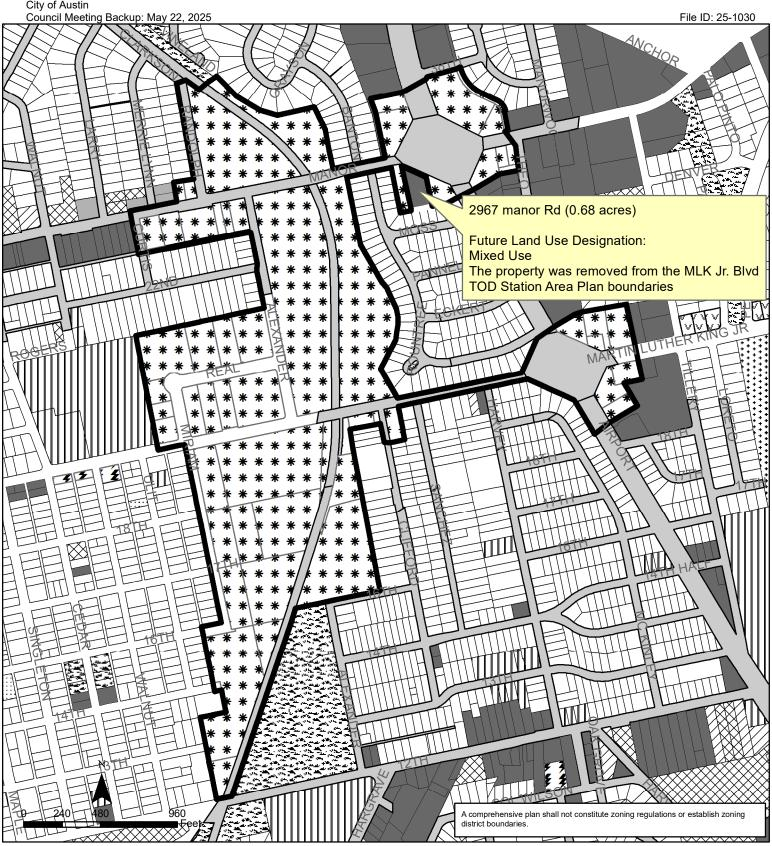
## Exhibit A Rosewood Neighborhood Planning Area NPA-2024-0008.02

This product is for informational purposes and may not have been prepared for or be suitable for legal, engineering, or surveying purposes. It does not represent an on-the-ground survey and represents only the approximate relative location of property boundaries.

This product has been produced by the Planning Department for the sole purpose of geographic reference. No warranty is made by the City of Austin regarding specific accuracy or completeness.





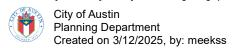


### **Exhibit B**

# Rosewood Neighborhood Planning Area and MLK Jr Blvd TOD Station Area Plan NPA-2024-0008.02

This product is for informational purposes and may not have been prepared for or be suitable for legal, engineering, or surveying purposes. It does not represent an on-the-ground survey and represents only the approximate relative location of property boundaries.

This product has been produced by the Planning Department for the sole purpose of geographic reference. No warranty is made by the City of Austin regarding specific accuracy or completeness.



#### **Future Land Use** <Null> Multi-Family Subject Tract Neighborhood Mixed Use Civic Office Commercial Recreation & Open Space Single-Family ∀ W Higher-Density Single-Family Mixed Residential Specific Regulating District Transportation Mixed Use Mixed Use/Office