NEIGHBORHOOD PLAN AMENDMENT REVIEW SHEET

<u>NEIGHORHOOD PLAN</u>: Crestview/Wooten Combined Neighborhood Plan (Wooten NP)

CASE#: NPA-2025-0017.01

PROJECT NAME: NPAs for the North Lamar Transit Center Station Area Vision Plan

PC DATE: March 25, 2025

ADDRESS/ES: See the attached list and map of specified properties

DISTRICT AREA: District 4

<u>SITE AREA</u>: 26 acres

OWNER/APPLICANT: Applicant: City of Austin Planning Department

AGENT: N/A

CASE MANAGER: Tim McCarthy

<u>PHONE</u>: 512-974-8092

DATE FILED: January 24, 2025

<u>STAFF EMAIL</u>: Tim.McCarthy@austintexas.gov

TYPE OF AMENDMENT:

Change in Future Land Use Designation

From: Crestview-Wooten Combined Neighborhood Plan (Wooten NP) FLUM **To:** Remove from Crestview-Wooten Combined Neighborhood Plan (Wooten NP) FLUM

NEIGHBORHOOD PLAN ADOPTION DATE: April 1, 2004

CITY COUNCIL DATE:

ACTION:

April 24, 2025 Postponed to May 22, 2025 at the staff's request. [J. Vela – 1st; V. Fuentes – 2nd] Vote: 11-0.

May 22, 2025 - To be considered by City Council

PLANNING COMMISSION RECOMMENDATION:

March 25, 2025 - Postponed to April 22, 2025 at the neighborhood's request. [A. Azhar – 1st; F. Maxwell – 2nd] Vote: 11-0.

April 22, 2025 - Approved staff's request to remove from Crestview/Wooten Combined Neighborhood Plan (Wooten NP) FLUM. [D. Skidmore – 1st; C. Haney – 2nd] Vote: 10-0 [A. Lan and N. Barrera-Ramirez off the dais].

STAFF RECOMMENDATION: Recommend removing the specified properties from the Crestview/ Wooten Combined Neighborhood Plan (Wooten NP) FLUM.

BASIS FOR STAFF'S RECOMMENDATION: As a companion to the possible adoption of the NLTC Station Area Vision Plan, the City is proposing this application to amend the Crestview/Wooten Combined Neighborhood Plan to remove the existing FLUM designation from the specified properties proposed to be covered by the NLTC Station Area Vision Plan FLUM.

PROPOSED LAND USE: The proposed removal of the FLUM designations from the Crestview/ Wooten Combined Neighborhood Plan results in the specified properties not having a FLUM designation in the Crestview/Wooten Combined Neighborhood Plan.

For the new proposed FLUM and specified property FLUM designations please refer to the North Lamar Transit Center (SCTC) Station Area Vision Plan: https://www.speakupaustin.org/ETODstationareas

	ETOD Typologies					
Yes	ETOD Typology Map: Located within a ¹ / ₂ -mile of an ETOD Typology Station Area(s) located throughout the Project Connect System. Name of Station Area: North Lamar Transit Center					
Yes	ETOD Typology: Enhance protection for low-income households and communities of color while ensuring affordability through sensitive development.Is the proposal consistent with ETOD Typology principles? Yes.					
2	Number of Yeses					

BACKGROUND:

Following City Council acceptance of the ETOD Policy Plan in March of 2023, a planning process was kicked off to support Equitable Transit-Oriented Development (ETOD) in the NLTC Station Area. This process involved three rounds of community engagement that informed the draft NLTC Station Area Vision Plan detailing the community's vision for future development in this area. This Vision Plan, which is currently available for public review, includes a proposed Future Land Use Map (FLUM) that intersects with the Crestview/Wooten Combined Neighborhood Plan FLUM.

These amendments are intended to ensure that the Future Land Use Map (FLUM) included in the NLTC Station Area Vision Plan governs the properties within the station area, thereby preventing any conflicts. Should City Council take action to adopt the NLTC Station Area Vision Plan, it will be attached to the Imagine Austin Comprehensive Plan.

PUBLIC MEETINGS:

• The ordinance-required community meeting was virtually held on March 4, 2025. The recorded meeting can be found here: <u>https://publicinput.com/neighborhoodplanamendmentcases</u>.

- Approximately 624 community meeting notices were mailed to people who rent or own property within 500 feet of the subject tract. Seven city staff members from the Planning Department were in attendance, including Stevie Greathouse, Ana Villarreal, Tim McCarthy, Maureen Meredith, Mark Walters, Carla Burrell, and Lucy Hall.
- Below are highlights from the Planning Department's presentation:

Meeting Overview:

The community meeting for the North Lamar Station Area Vision Plan gathered residents and stakeholders to discuss key aspects of the plan aimed at supporting housing, jobs, and services, improving connectivity, promoting sustainable and equitable growth, and providing access to public transit. Staff engaged in discussions with participants about the proposed removal of certain areas from the current neighborhood plan FLUM, the application of the proposed FLUM, the implementation of the ETOD Toolkit, and concerns about displacement and increased property taxes. The meeting provided a platform for community feedback, with multiple avenues for public input and details shared on upcoming Planning Commission and City Council hearings.

Q&A Session:

North Lamar Transit Center Station Area Vision Plan

- Plan aims to support a mix of housing meeting Austin Strategic Housing Blueprint goals
- Intention to avoid displacing lower-income residents in the area
- Concerns about walkability in the area and whether the area can truly become a walkable hub
- Questions about manufactured home communities in the area
- Vision plan focuses on activating area through additional commercial uses
- Proposed extension of Powell Lane to meet Anderson Square at US-183/Research Blvd
- CapMetro plans to activate transit center site with additional uses

Housing Affordability and Community Concerns

- Housing affordability ranges from subsidized to naturally occurring affordable housing
- ETOD Toolkit to be applied, leveraging public land for community benefits
- Plan aims to improve the public realm and guide city investments
- Discussion on federal funding involvement in the planning process

Transit Center Development and Future Land Use

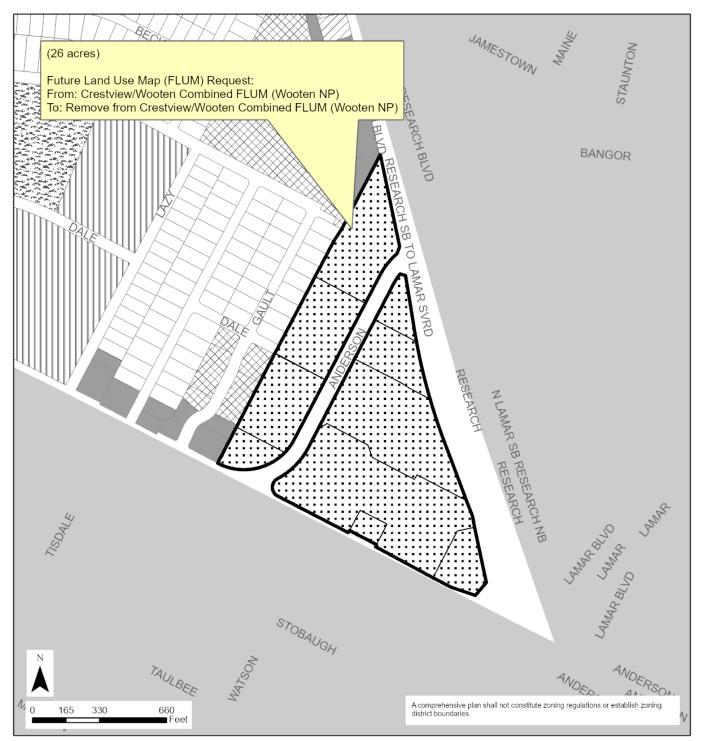
- CapMetro owns the transit center and can negotiate for more community amenities
- Plan proposes removing areas from the neighborhood plan future land use map
- A new future land use map will be included in the NLTC Station Area Vision Plan
- It is intended that Contact teams will continue to be notified of future changes to maps
- Discussion on potential rezoning and its impact on property owners

Community Engagement and Plan Details

- Planning Commission briefing scheduled for March 11, 2025
- Planning Commission hearing scheduled for March 25, 2025
- Multiple ways provided for the community to give feedback
- Explanation of proposed land use categories on the vision plan's future land use map

Next Steps and Closing Remarks

- Planning Commission hearing scheduled for March 25, 2025
- City Council hearing planned for April 24, 2025
- Public notices to be sent with hearing information and comment forms
- Meeting recording to be posted on the project's SpeakUp page for those who missed it
- Team available for one-on-one conversations with property owners as requested




Crestview/Wooten Combined Neighborhood Planning Area (Wooten NP) Proposed FLUM Changes

This product is for informational purposes and may not have been prepared for or be suitable for legal, engineering, or surveying purposes. It does not represent an on-the-ground survey and represents only the approximate relative location of property boundaries.

This product has been produced by the Planning Department for the sole purpose of geographic reference. No warranty is made by the City of Austin regarding specific accuracy or completeness.



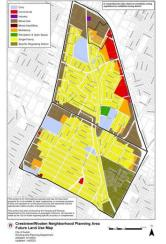


City of Austin Council Meeting Backup: Ma	y 22, 2025			File ID: 25-0876		
		Crestview	/Wooten Co	mbined Neighborhood Plan		
(Wooten NP) FLUM/ Parcelas para eliminar del FLUM del Plan Vecinal Crestview/Wooten						
Combinados (Wooten NP)						
Property Address/ Parcel ID/ Acreage/ Current Proposed Future Land Use/						
Dirección de la	Identificación	Acres	Future	Uso futuro de la tierra propuesto		
propiedad	de parcela	110705	Land Use/			
p: op count			Actual Uso			
			futuro de la			
			tierra			
				Remove from Crestview/Wooten Combined		
				NP (Wooten NP) FLUM/ Eliminar del		
W ANDERSON LN				FLUM del Plan Vecinal Crestview/Wooten		
78758	819258	1.23	Mixed Use	Combinados (Wooten NP)		
				Remove from Crestview/Wooten Combined		
1012 W ANDERSON				NP (Wooten NP) FLUM/ Eliminar del FLUM del Plan Vecinal Crestview/Wooten		
LN 78757	239666	0.387	Mixed Use	Combinados (Wooten NP)		
LIN 70757	237000	0.307	Winked Ose	Remove from Crestview/Wooten Combined		
				NP (Wooten NP) FLUM/ Eliminar del		
7950 RESEARCH BLVD				FLUM del Plan Vecinal Crestview/Wooten		
78758	704187	9.3779	Mixed Use	Combinados (Wooten NP)		
				Remove from Crestview/Wooten Combined		
				NP (Wooten NP) FLUM/ Eliminar del		
7920 ANDERSON SQ	227022	0.00.61		FLUM del Plan Vecinal Crestview/Wooten		
78757	237933	0.8961	Mixed Use	Combinados (Wooten NP)		
				Remove from Crestview/Wooten Combined		
8000 RESEARCH BLVD				NP (Wooten NP) FLUM/ Eliminar del FLUM del Plan Vecinal Crestview/Wooten		
78758	239670	4.9438	Mixed Use	Combinados (Wooten NP)		
10100	20000			Remove from Crestview/Wooten Combined		
				NP (Wooten NP) FLUM/ Eliminar del		
7950 ANDERSON SQ				FLUM del Plan Vecinal Crestview/Wooten		
78757	240382	2.633	Mixed Use	Combinados (Wooten NP)		
				Remove from Crestview/Wooten Combined		
OOO ANDEDCON CO				NP (Wooten NP) FLUM/ Eliminar del		
8000 ANDERSON SQ	240229	0 7242	Mino d II-	FLUM del Plan Vecinal Crestview/Wooten		
78757	240328	2.7343	Mixed Use	Combinados (Wooten NP)		
				Remove from Crestview/Wooten Combined NP (Wooten NP) FLUM/ <i>Eliminar del</i>		
8010 RESEARCH BLVD				FLUM del Plan Vecinal Crestview/Wooten		
78758	239664	0.7869	Mixed Use	Combinados (Wooten NP)		
				Remove from Crestview/Wooten Combined		
				NP (Wooten NP) FLUM/ Eliminar del		
8120 RESEARCH BLVD				FLUM del Plan Vecinal Crestview/Wooten		
78758	240329	3.3795	Mixed Use	Combinados (Wooten NP)		

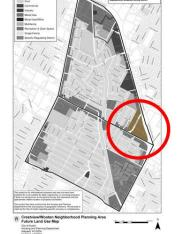
Staff's Presentation at the Community Meeting

NPA-2025-0017.01

Crestview/Wooten Combined Neighborhood Plan (Wooten NP)











NPA-2025-0017.01

Crestview/Wooten Combined Neighborhood Plan (Wooten NP)

